

# TODAY'S DISCUSSION

How to manage geospatial information on a regional scale

Presentation Overview
Why this tool is Important
Our Gonvernment Organizational Structure
Our Work as Regional Coordination
A Look on Geonode
Contact Info





## NEED

TO SEE EFFECTIVELY WHERE AND WHO WE ARE IMPACTING WITH THE INVESTMENTS

TO IMPROVE OUR LAND-USE PLANNING PROCESS

TO VISUALIZE AND PROTECT OUR NATURAL RESOURCES


# SOLUTION

REGIONAL COORDINATION

GEONODO, AN OPEN CODE WEB APPLICATION

# REGIONAL SCALE GOVERNMENT

ARTICULATED WITH THE NATIONAL GOVERNMENT



# REGIONAL COORDINATION OF THE NATIONAL SYSTEM OF TERRITORIAL INFORMATION

ARTICULATED WITH NATIONAL SYSTEM OF TERRITORIAL INFORMATION



#### ORGANIZATIONAL SCHEME



MINISTRY OF NATIONAL ASSETS [NATIONAL LEVEL]





REGIONAL GOVERMENT [REGIONAL LEVEL]





# PUBLIC INSTITUTIONS NEED TO INTEGRATE THEIR PLANNING AND INVESTMENT IN A BETTER WAY

OUR WORK IS TO COORDINATE THIS COLLABORATION AND OFFER A TOOL THAT IS ABLE TO MAKE THIS LABOUR EASY AND UNDERSTANDABLE FOR EVERY PERSON





### THE IMPORTANCE

Authorities, planners, and citizens need to visualize accurate thematic models of our Region.

We needed to decide what information is strategical for us. Why? Because different institutions generate big amounts of different kind of information for different purposes and with different scales. We asked to selected institutions to assing a responsible whom is now a permanent part of a Regional Comission for the National Sistem of Territorial Information that is responsible this work in the Region, this comission is lead by the Regional Coordination, dependant of the Regional Government of Valparaíso.

# WHAT WE WANT TO ACHIEVE

#### AND WE ARE not INTENDED TO ACHIEVE

There are similar tools like this in a good amount of public institution, but our distinctive element is that our Regional Government is a centralized institution, at regional scale, that can and must integrate and unify the work of the sectorial institutions. Doing this we can elaborate and display one or more strategic models, or "viewers" in the Geonodo platform.

A main goal is to increase the human capital, the knowledge, instaurated in every public institution. We encourage to every participant in the administration of Geonodo platform to be an active member, giving to our Regional Government the most fresh and integrated geospatial information, this will allow us to know "what's goin on" in our territory.


#### OUR WORK PLAN



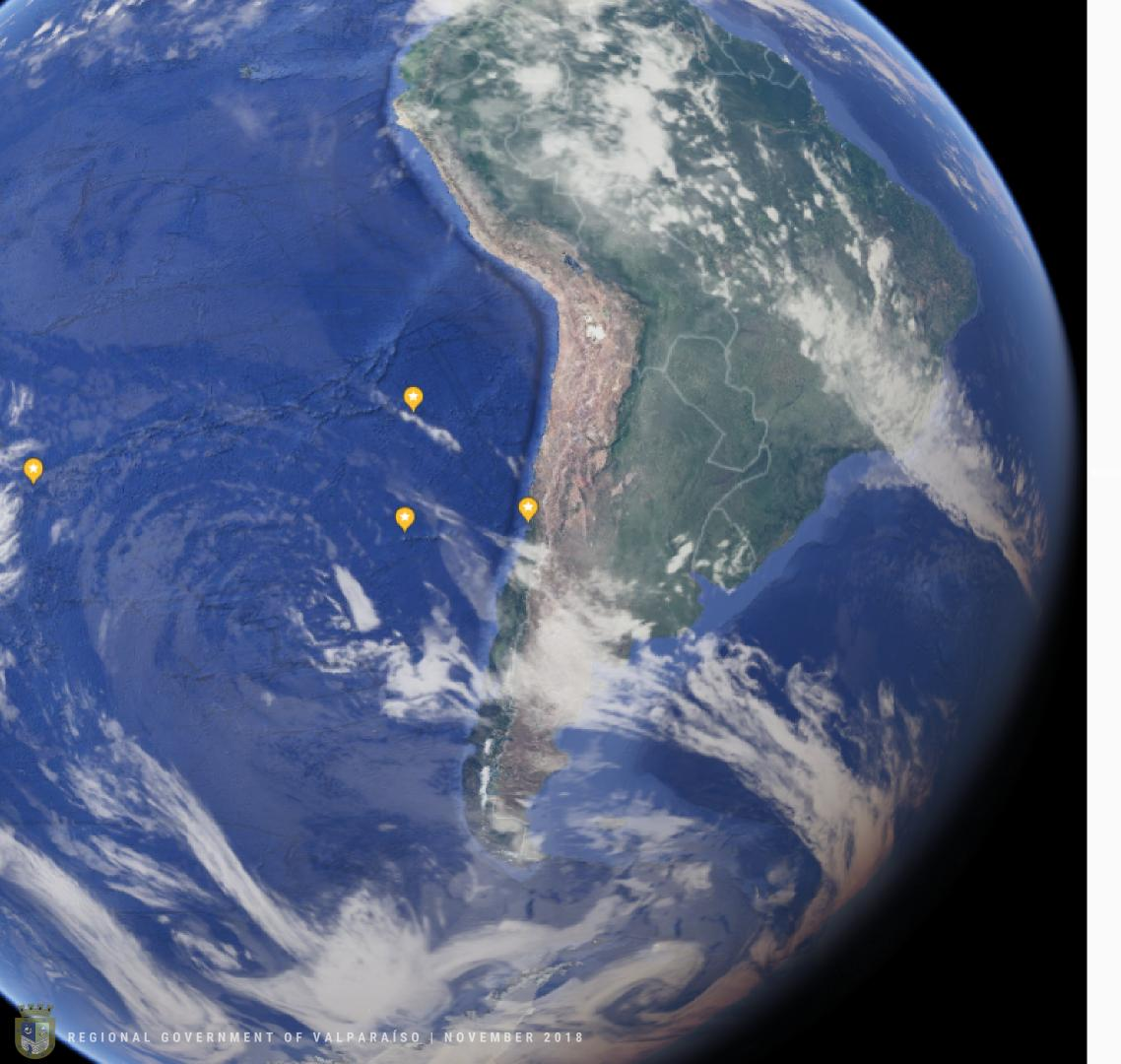
Increase capabilities of people working in public institutions



Decide what's the primordial information we need



Give access to the platform and start uploading information



## 3 VIEWERS

OF GENERAL INTEREST INFORMATION

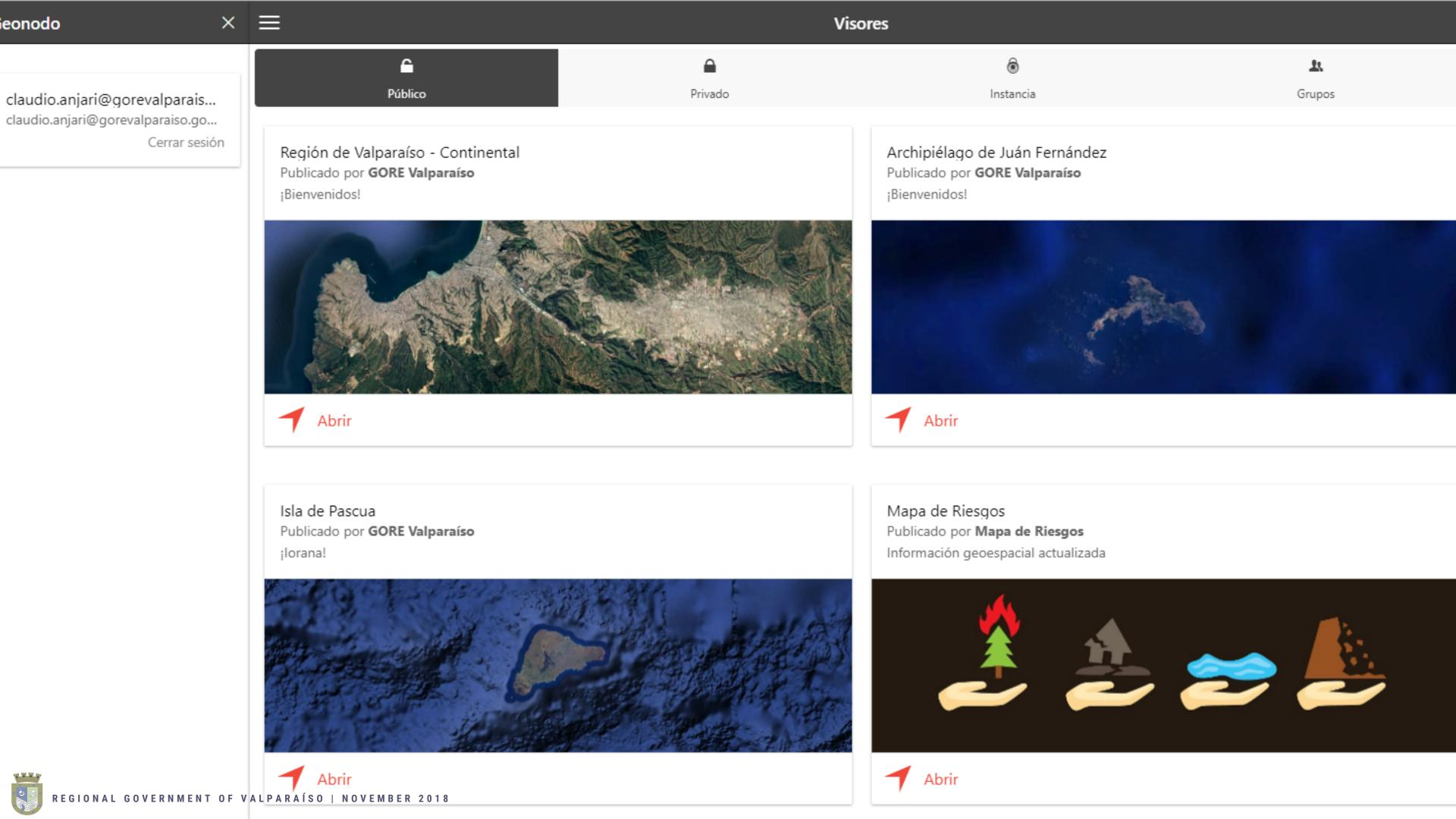
1 CONTINENTAL SECTION
2 ISLANDS

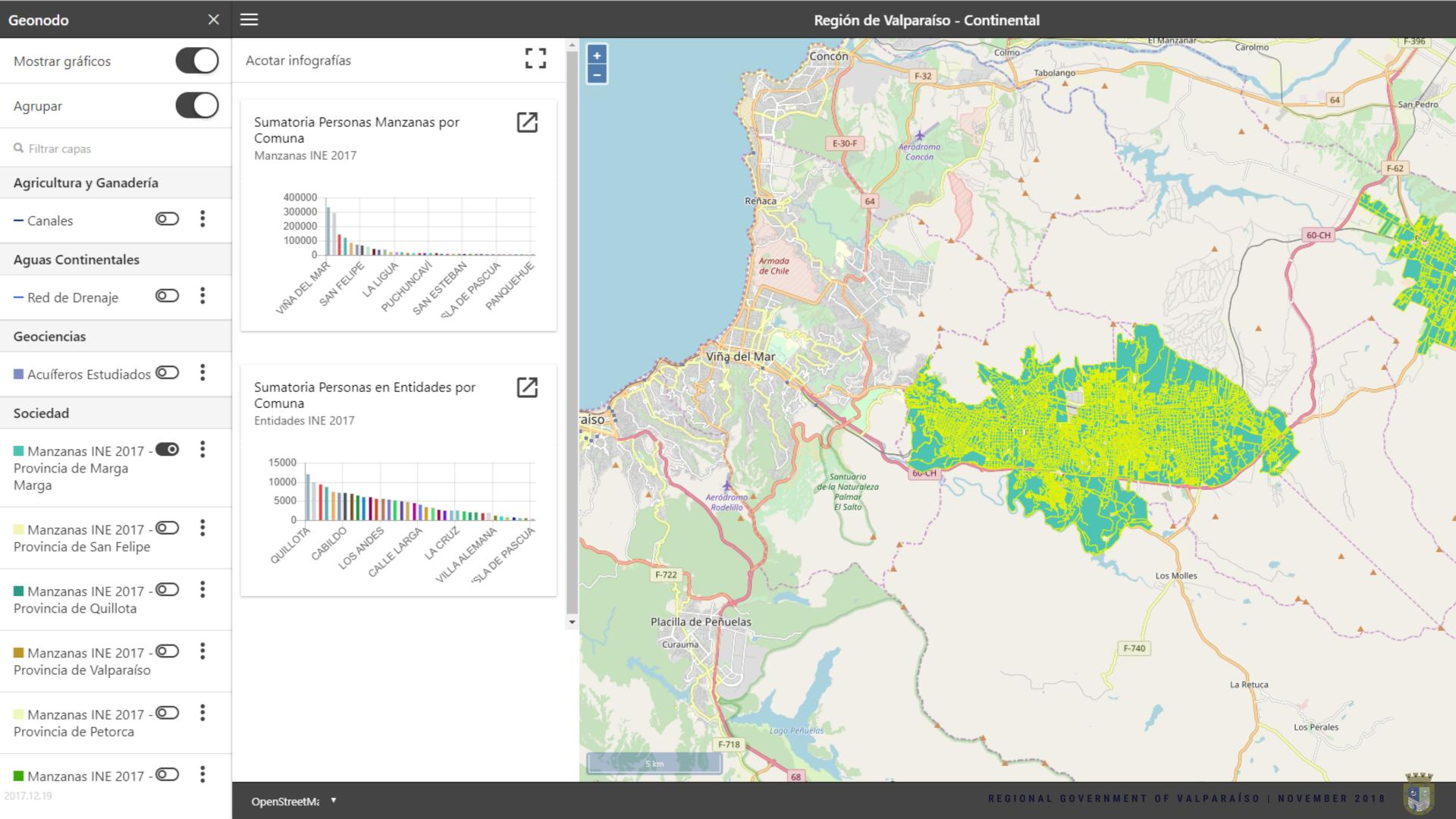
# 3 VIEWERS

OF STRATEGIC INFORMATION

1 REGIONAL MAP FOR THE REGIONAL
COMISSION OF TRANSPORT
1 REGIONAL MAP OF NATURAL HAZARDS AND
RISKS

1 REGIONAL MAP FOR THE ELDERLY PEOPLE





#### **CONTACT INFORMATION**

#### Regional Government Region of Valparaíso



Planning and Development Division

#### **Government of Chile**



#### **Email address**

claudio.anjari@gorevalparaiso.gob.cl

#### **Phone number**

+56 32 2655 312

+56 9 99810138

